Point-in-Time Count Overview January 23, 2023

Total People

575 Emergency Shelter **Transitional** Housing

Out of Doors

Abandoned Building

Jail or Care Facility Fewer than 90 Days (homeless prior to entry)

Adults with a **Serious Mental Illness**

Adults with a **Unaccompanied Youth** Substance Use Disorder and Young Adults

Veterans

Chronically Homeless

Adult Survivors of Domestic Violence

these 1285 individuals were in 1028 households:

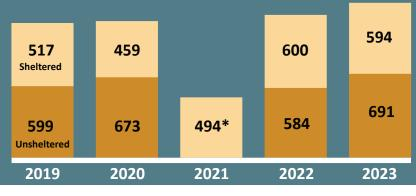
Households with **Adults and Children**

Households with only Children

Households with only Adults

Snohomish County Point-in-Time **History**

*In 2021, the county was granted an exception from conducting the **Unsheltered count due to COVID-19** safety concerns.



these 1285 individuals were:

1106 or 86.1% Non-Latin(a)(o)(x) 179 or 13.9% Latin(a)(o)(x)

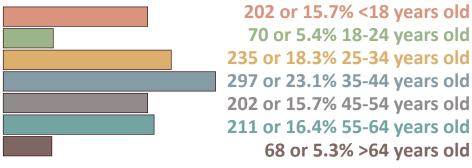


2023 **PIT Data**

2022 Census **Estimates for Snohomish County**

77.5% White

https://www.census.gov/quickfacts/snohomishcountywashington

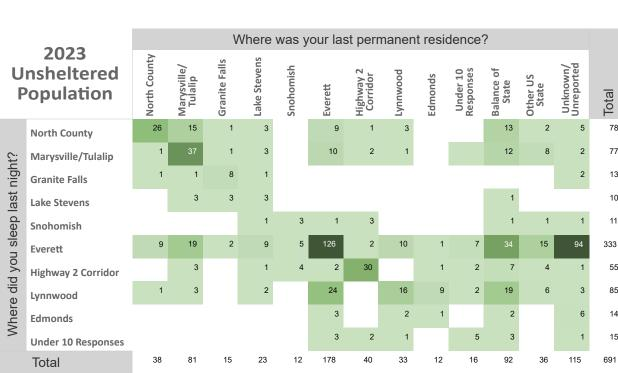


2 or 0.2% Questioning

112 or 8.7% 18 or 1.4% 38 or 3.0% 65 or 5.1% 71 or 5.5%

981 or 76.3%

Black, African American, or African 10.0% Asian or **Asian American** American Indian, Alaska 2.0% **Native, or Indigenous Native Hawaiian** 0.8% or Pacific Islander **Multiple Races**



To avoid the possibility of identification, areas with fewer than 10 responses have been grouped together. Where not identified separately, "Marysville/Tulalip" includes Smokey Point; "North County" includes Arlington, Darrington, Silvana, and Stanwood; "Highway 2 Corridor" includes Gold Bar, Index, Monroe, Startup, and Sultan; and "Under 10 Responses" includes Bothell, Mill Creek, Mountlake Terrace, and Mukilteo.

745 or 58.0% Male 526 or 40.9% Female 7 or 0.5% Transgender 5 or 0.4% Not exclusively Male or Female

